



## City of Yorba Linda, Local Control, Residential Neighborhood, Open Space Protection Measure

To maintain local control over land use decisions; protect open space, single-family residential neighborhood character, height limits; limit traffic; shall Yorba Linda retain voter-approved development restrictions, adopt land use plans developed by residents including mixed-use housing, retaining/attracting businesses at Savi Ranch; limiting new housing density in areas including Richfield/Christmas Tree Farm and Buena Vista, vacant land at Fairmont/Quarter Horse Drive; requiring developer fees supporting parks/schools and public oversight?

#### What your vote means

YES	NO
A "yes" vote on Measure JJ is a vote in favor of amendments to City of Yorba Linda land use laws applicable to certain property locations and allows the City to retain local land use control and comply with legal requirements.	A "no" vote on Measure JJ is a vote against amendments to City of Yorba Linda land use laws applicable to certain property locations and will make the City susceptible to potential legal ramifications.

### For and against

FOR	AGAINST
Frank Stefano Stefano Golden Baked Ham Small Business Owner	No argument against this measure was submitted.
Beth Haney	
Donald LaCommare YLPA President	
David Romacinski DDS	



**11** 

Full Text of Measure JJ City of Yorba Linda

**ORDINANCE NO. 2024-1109** 

AN ORDINANCE OF THE CITY COUNCIL OF THE CITY OF YORBA LINDA AMENDING THE TEXT OF THE LAND USE ELEMENT AND AMENDING THE LAND USE DIAGRAM OF THE YORBA LINDA GENERAL PLAN (GENERAL PLAN AMENDMENT 2024-02) PURSUANT TO THE IMPLEMENTATION PROGRAMS OF THE CITY OF YORBA LINDA 2021-2029 HOUSING ELEMENT, WITH THE ADOPTION OF EACH INDIVIDUAL ITEM IDENTIFIED IN GENERAL PLAN AMENDMENT 2024-02 CONTINGENT UPON APPROVAL BY A MAJORITY VOTE OF THE ELECTORATE OF THE CITY OF YORBA LINDA IN COMPLIANCE WITH THE YORBA LINDA RIGHT-TO-VOTE AMENDMENT

WHEREAS, under California law, every city must adopt a general plan, which must include specified mandatory elements, in furtherance of the State policy to provide a comprehensive, long-term plan for the physical development and use of property within a city's jurisdiction; and

WHEREAS, under California law, every city has the authority to adopt and amend a zoning code pursuant to a city's general police power, which allows for the orderly division of property within a city's jurisdiction into compatible uses and development standards so as to improve and protect the general welfare; and

WHEREAS, under California law, all of the elements within a city's general plan must be internally consistent, and all zoning must be in conformity with a city's general plan; and

WHEREAS, on October 28, 2016, the City of Yorba Linda (City) adopted its current General Plan (General Plan); and

WHEREAS, the City may amend all or part of its adopted General Plan to promote the public interest up to four times during any calendar year pursuant to Government Code Section 65358; and

WHEREAS, under California law, Government Code Section 65580 et seq. (Housing Element Law), every city in the State is required to periodically review and update the housing element of a general plan for the city, every city is mandated to include State-specified content in a housing element, and every city is required to submit a draft of its housing element to the California Department of Housing and Community Development (HCD) for review and determination as to whether the city's draft housing element substantially complies with the Housing Element Law; and

WHEREAS, between October 2020 and August 2022, City staff conducted numerous study sessions and community workshops with stakeholders, consultants, and members of the public to comment and provide direction on the content of the City's draft housing element, and conducted numerous public hearings related to the adoption of several General Plan Amendments and Zoning Code Amendments to implement the 2021-2029 Housing Element that was conditionally certified by HCD on April 8, 2022; and

WHEREAS, when adopting these General Plan Amendments and Zoning Code Amendments, it was determined that they were contingent upon a successful approval by the voters of the City of Yorba Linda of General Plan Amendment 2022-02 and Zoning Code Amendment 2022-02, which was presented to the electorate of the City as Measure Z as part of the November 2022 General Election; and

WHEREAS, the Orange County Registrar of Voters determined that Measure Z failed to receive the approval of a majority of the electorate of the City, and therefore, General Plan Amendments 2022-01 and 2022-02 and Zoning Code Amendments 2022-01 and 2022-02 did not become effective; and

WHEREAS, in order to retain its conditional certification of its Housing Element from the HCD, the City is required to present a rezoning plan to the general electorate of the City by the General Election in November 2024, the City has revised its Housing Element and its associated implementation programs; and

WHEREAS, since November 2022, the City has prepared a revised draft Housing Element update through a robust public outreach effort of seven public workshops, which attracted nearly 400 residents from a diversity of backgrounds, ethnicities, age groups, political affiliations, geography within the city, housing tenure, and varying perspectives on housing; and

WHEREAS, this revised draft Housing Element was submitted to HCD for consideration and it was determined on February 23, 2024 that the City's draft Housing Element was found to be in substantial conformance with State housing laws; and

WHEREAS, the City of Yorba Linda 2021-2029 Housing Element identifies for the applicable 2021-2029 planning period the housing needs in the community and programs to achieve the housing goals, policies and objectives of the City, which substantially comply with State-mandated content under the State Housing Element law pursuant to the certification issued by HCD on April 8, 2022; and

WHEREAS, the adopted Housing Element includes implementation programs that, if and when adopted by the City Council by separate and subsequent approvals from the approval of the Housing Element, would commence implementing actions (i) to amend the Land Use Element and Land Use Map of the City's General Plan; and, (ii) to amend specified sections of the City of Yorba Linda Zoning Code, Title 18 of the Yorba Linda Municipal Code (Zoning Code) and Zoning Map; and

WHEREAS, the implementation programs included in the adopted Housing Element are intended to be carried out separately from the adoption by the City Council of the Housing Element to facilitate the compliance, if and as applicable, with the requirements of the Yorba Linda Right-to-Vote Amendment, Yorba Linda Municipal Code Section 18.01.010 et seq. (commonly known as "Measure B"), and are intended to preserve HCD's certification of the adopted Housing Element for the entirety of the 2021-2029 planning period; and

WHEREAS, the City Council has determined that the proposed amendments to specified provisions in the City of Yorba Linda Land Use Diagram, as identified in <a href="Exhibit" "A" attached to this Ordinance and incorporated herein by this reference ("General Plan Amendment 2024-02"), each constitute a "Major Amendment" as defined in the Yorba Linda Right-to-Vote Amendment (Measure B) and are therefore individually and/or collectively subject to the approval of a majority vote of the electorate of the City to become effective; and



Section  $oldsymbol{11}$ 

WHEREAS, General Plan Amendment 2024-02 would amend the Land Use Element of the General Plan to increase the total residential capacity in the Community Core/Downtown Historical District Area Plan by 166 dwelling units to account for Sites S3-082, S3-204, and S4-075; and

WHEREAS, General Plan Amendment 2024-02 would amend the Land Use Element of the General Plan to increase the total residential capacity in the West Bastanchury Area Plan by 194 dwelling units to account for Sites S3-203 and S3-210; and

WHEREAS, General Plan Amendment 2024-02 would amend the Land Use Diagram by changing the land use designations for the following sites to "Residential - High": APN #322-061-01, -08, -10, -12 -13, -14, -15, -16, -17, -18, -18, -19, -20, -21 (Site S1-200), APN #323-311-03 (Site S4-075), APN #334-101-39, -40 (Site S3-082), APN #323-081-35, -36 (Site S4-204B), APN #323-051-26, -27 (Site S3-211), APN #323-231-18, -19 (Site S4-200), APN #343-591-05, -06, -07, -25 (Site S3-207); and

WHEREAS, General Plan Amendment 2024-02 includes provisions that are part of the implementation programs and implementing actions of the adopted Housing Element, and is necessary to ensure that the Land Use Element and Housing Element will be internally consistent within the City's General Plan, as required by State law; and

WHEREAS, the proposed revisions in General Plan Amendment 2024-02 are internally consistent with the other elements of the General Plan; and

WHEREAS, notices of a public hearing were published, posted, and delivered in accordance with State and City laws for the consideration by the Planning Commission of the proposed amendments to the Land Use Element of the General Plan and General Plan Land Use Diagram (referred to herein as "General Plan Amendment 2024-02") as part of the consideration of the proposed Housing Element and implementation programs included therein; and

WHEREAS, General Plan Amendment 2024-02 as identified in Exhibit "A" attached to this Ordinance, includes all of the amendments to the General Plan and General Plan Land Use Diagram that constitute a "Major Amendment" as defined in the Yorba Linda Right-to-Vote Amendment (Measure B) and are therefore individually and/or collectively subject to the approval of a majority vote of the electorate of the City to become effective. General Plan Amendment 2024-01 includes all of the amendments to the General Plan that do not constitute "Major Amendments" as defined in the Yorba Linda Right-to-Vote Amendment (Measure B) and are therefore not subject to the approval of a majority vote of the electorate of the City to become effective.; and

WHEREAS, in accordance with State and City laws, on May 15, 2024, the Planning Commission conducted a public hearing to receive public testimony with respect to General Plan Amendment 2024-02 as part of the consideration of the adopted Housing Element implementation programs included therein; and

WHEREAS, the Planning Commission considered the information provided by City staff, the public testimony, and the evidence presented at the Planning Commission public hearing on May 15, 2024, which includes, without limitation, the staff reports submitted by the Community Development Department; and

WHEREAS, on May 15, 2024, the Planning Commission, at a regular public meeting, considered and decided to recommend to the City Council the approval of General Plan Amendment 2024-02, subject to compliance, as applicable, with the requirements of Yorba Linda Right-to-Vote Amendment (Measure B), in furtherance of the implementation programs included in the Housing Element; and

WHEREAS, notices of a public hearing were published, posted, and delivered in accordance with State and City laws for the consideration by the City Council of General Plan Amendment 2024-02 as part of the consideration of the adopted Housing Element implementation programs included therein; and

WHEREAS, in accordance with State and City laws, on August 2, 2024, the City Council conducted a public hearing to receive public testimony with respect to General Plan Amendment 2024-02 as part of the consideration of the Housing Element implementation programs included therein; and

WHEREAS, the City Council considered the information provided by City staff, the public testimony, and the evidence presented at the public hearing on August 2, 2024, which includes, without limitation, the staff reports submitted by the Community Development Department.

#### NOW, THEREFORE, THE CITY COUNCIL OF THE CITY OF YORBA LINDA DOES HEREBY ORDAIN AS FOLLOWS:

Section 1. On August 2, 2022, the City Council certified a Program Environmental Impact Report (PEIR) for the 2021-2029 Housing Element through Resolution No. 2022-5817. Pursuant to 14 California Code of Regulations, § 15164, an Addendum to the Program Environmental Impact Report for the City of Yorba Linda 2021-2029 Housing Element Implementation Programs (State Clearinghouse # 2022040574) has been prepared.

The City, serving as the CEQA Lead Agency for the Revised Project (see CEQA Guidelines Sections 15050-15051), determined in its independent judgment that the Revised Project does not meet any of the circumstances from CEQA Guidelines Section 15162 and that an Addendum to the 2022 Certified PEIR is the appropriate CEQA compliance document for the Revised Project. The City's finding is based on the following facts:

- a. As demonstrated in Section 4.0 of the Addendum, the Revised Project would not require major revisions to the previously-certified 2022 Certified PEIR because implementation of the Revised Project would neither result in any significant impacts to the physical environment that were not already disclosed in the 2022 Certified PEIR nor result in substantial increases in the severity of the environmental impacts previously disclosed in the 2022 Certified PEIR.
- b. Subsequent to the certification of the 2022 Certified PEIR, no substantial changes in the circumstances under which the Revised Project would be undertaken have occurred that would require major revisions to the 2022 Certified PEIR due to the involvement of new significant environmental effects or a substantial increase in the severity of previously identified significant effects.
- c. There is no evidence in the public record that new information of substantial importance has become available that is applicable to the Revised Project and/or the City (Project site), that was not known and could not have been known with the exercise of reasonable diligence at the time the 2022 Certified PEIR was certified and would alter the conclusions of the 2022 Certified PEIR.



11

<u>Section 2.</u> The City Council has read and considered the amendments to the General Plan (referred to herein as "General Plan Amendment 2024-02") as part of the consideration of the adopted Housing Element implementation programs included therein.

Section 3. Pursuant to Section 18.36.675 of the Yorba Linda Zoning Code, the City Council finds that General Plan Amendment 2024-02 is necessary to ensure that the General Plan is consistent within the City's other General Plan policies, goals and objectives, specifically the Housing Element, and is consistent with the objectives of the Zoning Code.

Section 4. The City Council finds that General Plan Amendment 2024-02 is necessary to implement the Housing Element programs established in the 2021-2029 Housing Element, and as approved by the State of California, and would permit and encourage the development of affordable housing opportunities pursuant to the Regional Housing Needs Assessment (RHNA) requirements, as set forth in the Housing Element Law and applicable State Guidelines, in locations adjacent to supporting services and public transportation provided they are compatible with, and will not adversely impact, the integrity and continuity of adjacent uses.

Section 5. The City Council hereby accepts the recommendation of the Planning Commission as modified herein to adopt General Plan Amendment 2024-02 as part of the consideration of the adopted Housing Element implementation programs included therein.

Section 6. The City Council hereby adopts General Plan Amendment 2024-02, subject to each item identified therein to become effective only upon the approval by a majority vote of the electorate of the City of Yorba Linda voting "YES" on a ballot measure for the adoption of that item of General Plan Amendment 2024-02 at a duly noticed and held regular or special election of the electorate of the City of Yorba Linda.

Section 7. Pursuant to Elections Code section 9222, the City Council by subsequent ordinance or resolution shall identify the date of the election during which items identified in General Plan Amendment 2024-02 will be submitted for consideration by the electorate of the City of Yorba Linda, which election date shall be held not less than eighty-eight (88) days after the date of the subsequent ordinance or Ordinance ordering the election. Upon the ordering of the election by the City Council, the City Clerk shall be authorized and directed to take any and all necessary and proper actions to submit any identified items in General Plan Amendment 2024-02 to a vote of the electorate of the City of Yorba Linda in accordance with applicable State, County, and City laws, including the Yorba Linda Right-to-Vote Amendment (Measure B). The City Council hereby reserves the authority to submit the items identified in General Plan Amendment 2024-02 to a vote of the electorate of the City of Yorba Linda in separate elections. None of the items identified in General Plan Amendment 2024-02 shall take effect until approved by a majority vote of the electorate of the City of Yorba Linda.

Section 8. If any section, subsection, sentence, clause, phrase, or portion of this Ordinance is, for any reason, held to be invalid or unconstitutional by the decision of any court of competent jurisdiction, such decision shall not affect the validity of the remaining portions of this Ordinance. The City Council of the City of Yorba Linda hereby declares that it would have adopted this Ordinance and each section, subsection, sentence, clause, phrase, or portion thereof, irrespective of the fact that any one or more sections, subsections, sentences, clauses, phrases, or portions thereof may be declared invalid or unconstitutional.

Section 9. This Ordinance is contingent upon a successful approval by the voters of the City of Yorba Linda and shall go into effect ten (10) days after such successful vote is declared by the legislative body.

Section 10. The City Clerk shall certify to the passage and adoption of this Ordinance, and shall cause the same to be published within fifteen (15) days after passage in accordance with law and as designated by resolution of the City Council, and shall cause this Ordinance and its certification, together with proof of publication, to be entered into the Book of Ordinances of the City of Yorba Linda.

#### **EXHIBIT "A"**

GENERAL PLAN AMENDMENT 2024-02 (Comprised of Item #1 - Item #8)

MODIFICATIONS TO THE TEXT OF THE LAND USE ELEMENT OF THE CITY OF YORBA LINDA GENERAL PLAN

Item No.	Page/Location	Amendment/Change
1	LU-25	Allowing multi-family housing between 20 to 60 DU/AC may be considered for specified sites within SAVI Ranch as described in the Housing Element.
2	LU-26	Increase the total residential capacity in the Community Core/Downtown Historical District Area Plan by 166 dwelling units to account for Sites S3-082, S3-204 and S4-075
3	LU-28	Increase the total residential capacity in the West Bastanchury Area Plan by 194 dwelling units to account for Sites S3-203 and S3-210



MODIFICATIONS TO THE LAND USE DIAGRAM OF THE CITY OF YORBA LINDA GENERAL PLAN

Item No.	Page/ Location	Site No.	Site Description	Amendment/Change		
4	Мар	Site S1-200	APN #322-061-01, -08,- 10, -12 -13, -14, -15, -16, -17, -18, -18, -19, -20, - 21	Replace Land Use Diagram with updated version showing that the land use designation for this site has changed from "Residential – Medium Low" to "Residential - High".		
5	Мар	Site S4-200	APN #323-231-18, -19	Replace Land Use Diagram with updated version showing that the lar use designation for this site has changed from "Residential – Medium" "Residential - High"		
6	Мар	Site S4- 204B	APN 323-081-35, -36	Replace Land Use Diagram with updated version showing that the land u designation for this site has changed from "Residential – Medium Low" "Residential - High"		
7	Мар	Site S3-211	APN #323-051-26, -27	Replace Land Use Diagram with updated version showing that the use designation for this site has changed from "Residential – Mediu" (Residential - High"		
8	Мар	Site S3-207	APN #343-591-05, -06, -07, -25,	Replace Land Use Diagram with updated version showing that the land use designation for this site has changed from "Residential – Medium" to "Residential - High"		

#### Exhibit B

#### **ORDINANCE NO. 2024-1111**

AN ORDINANCE OF THE CITY COUNCIL OF THE CITY OF YORBA LINDA AMENDING THE CITY OF YORBA LINDA ZONING CODE AND ZONING MAP (ZONING CODE AMENDMENT 2024-02) PURSUANT TO THE IMPLEMENTATION PROGRAMS OF THE CITY OF YORBA LINDA 2021-2029 HOUSING ELEMENT, WITH THE ADOPTION OF EACH INDIVIDUAL ITEM IDENTIFIED IN ZONING CODE AMENDMENT 2024-02 CONTINGENT UPON APPROVAL BY A MAJORITY VOTE OF THE ELECTORATE OF THE CITY OF YORBA LINDA IN COMPLIANCE WITH THE YORBA LINDA RIGHT-TO-VOTE AMENDMENT

WHEREAS, under California law, every city must adopt a general plan, which must include specified mandatory elements, in furtherance of the State policy to provide a comprehensive, long-term plan for the physical development and use of property within a city's jurisdiction; and

WHEREAS, under California law, every city has the authority to adopt and amend a zoning code pursuant to a city's general police power, which allows for the orderly division of property within a city's jurisdiction into compatible uses and development standards so as to improve and protect the general welfare; and

WHEREAS, under California law, all of the elements within a city's general plan must be internally consistent, and all zoning must be in conformity with a city's general plan; and

WHEREAS, on October 28, 2016, the City of Yorba Linda (City) adopted its current General Plan (General Plan); and

WHEREAS, the City may amend all or part of its adopted General Plan to promote the public interest up to four times during any calendar year pursuant to Government Code Section 65358; and

WHEREAS, under California law, Government Code Section 65580 et seq. (Housing Element Law), every city in the State is required to periodically review and update the housing element of a general plan for the city, every city is mandated to include State-specified content in a housing element, and every city is required to submit a draft of its housing element to the California Department of Housing and Community Development (HCD) for review and determination as to whether the city's draft housing element substantially complies with the Housing Element Law; and

WHEREAS, between October 2020 and August 2022, City staff conducted numerous study sessions and community workshops with stakeholders, consultants, and members of the public to comment and provide direction on the content of the City's draft housing element, and conducted numerous public hearings related to the adoption of several General Plan Amendments and Zoning Code Amendments to implement the 2021-2029 Housing Element that was conditionally certified by HCD on April 8, 2022; and

WHEREAS, when adopting these General Plan Amendments and Zoning Code Amendments, it was determined that they were contingent upon a successful approval by the voters of the City of Yorba Linda of General Plan Amendment 2022-02 and Zoning Code Amendment 2022-02, which was presented to the electorate of the City as Measure Z as part of the November 2022 General Election; and

WHEREAS, the Orange County Registrar of Voters determined that Measure Z failed to receive the approval of a majority of the electorate of the City, and therefore, General Plan Amendments 2022-01 and 2022-02 and Zoning Code Amendments 2022-01 and 2022-02 did not become effective; and



Section 11

WHEREAS, in order to retain its conditional certification of its Housing Element from the HCD, the City is required to present a rezoning plan to the general electorate of the City by the General Election in November 2024, the City has revised its Housing Element and its associated implementation programs; and

WHEREAS, since November 2022, the City has prepared a revised draft Housing Element update through a robust public outreach effort of seven public workshops, which attracted nearly 400 residents from a diversity of backgrounds, ethnicities, age groups, political affiliations, geography within the city, housing tenure, and varying perspectives on housing; and

WHEREAS, this revised draft Housing Element was submitted to HCD for consideration and it was determined on February 23, 2024 that the City's draft Housing Element was found to be in substantial conformance with State housing laws; and

WHEREAS, the City of Yorba Linda 2021-2029 Housing Element identifies for the applicable 2021-2029 planning period the housing needs in the community and programs to achieve the housing goals, policies and objectives of the City, which substantially comply with State-mandated content under the State Housing Element law pursuant to the certification issued by HCD on April 8, 2022; and

WHEREAS, the adopted Housing Element includes implementation programs that, if and when adopted by the City Council by separate and subsequent approvals from the approval of the Housing Element, would commence implementing actions (i) to amend the Land Use Element and Land Use Map of the City's General Plan; and, (ii) to amend specified sections of the City of Yorba Linda Zoning Code, Title 18 of the Yorba Linda Municipal Code (Zoning Code) and Zoning Map; and

WHEREAS, the implementation programs included in the adopted Housing Element are intended to be carried out separately from the adoption by the City Council of the Housing Element to facilitate the compliance, if and as applicable, with the requirements of the Yorba Linda Right-to-Vote Amendment, Yorba Linda Municipal Code Section 18.01.010 et seq. (commonly known as "Measure B"), and are intended to preserve HCD's certification of the adopted Housing Element for the entirety of the 2021-2029 planning period; and

WHEREAS, the City Council has determined that the proposed amendments to specified provisions in the City of Yorba Linda Zoning Code (Title 18 of the Yorba Linda Municipal Code) and the Zoning Map, as identified in <a href="Exhibit" "A" attached to this Ordinance and incorporated herein by this reference ("Zoning Code Amendment 2024-02"), each constitute a "Major Amendment" as defined in the Yorba Linda Right-to-Vote Amendment (Measure B) and are therefore individually and/or collectively subject to the approval of a majority vote of the electorate of the City to become effective; and

WHEREAS, Zoning Code Amendment 2024-02 would amend Table 18.10-2 (Residential Development Standards) to modify the maximum building height in the RM-20 zoning designation to "40 feet or 3 stories, whichever is less"; and

WHEREAS, Zoning Code Amendment 2024-02 would amend the text of the West Bastanchury Planned Development (PD) for District II to create Area A, which would adhere to the existing District II development standards, for the following sites: APN #323-181-03, #323-191-10 through 44, #323-191-06, -07, -46, and #323-201-08 through 39; and to create Area B, which would adhere to the RM (Residential Multi-family) zone development standards for the following sites: APN# 323-181-04, -05, 06, -07, and Area B would be limited to no more than 98 total units as described in Exhibit A; and

WHEREAS, Zoning Code Amendment 2024-02 would amend the text of the Savi Ranch Planned Development (PD) to allow multi-family residential uses consistent with the Housing Element for the following sites: APN #352-231-01, -02, -03, -04, -05, -06, -07, -08, -09, -012, and 352-116-14 as described in Exhibit A; and

WHEREAS, Zone Change 2024-02, which consists of proposed amendments to the Zoning Map, as identified in Exhibit A, is considered to be a part of Zoning Code Amendment 2024-02; and

WHEREAS, Zone Change 2024-02 would amend the Zoning Map by changing the zoning designations for the following sites to "Residential Multiple Family" (R-M) to allow a maximum residential density of ten (10) dwelling units per acre: APN #343-591-05, -06, -07, -25 (Site S3-207), APN #323-051-26, -27 (Site S3-211); and

WHEREAS, Zone Change 2024-02 would amend the Zoning Map by changing the zoning designations for the following sites to "Residential Multiple Family 20" (RM-20) to allow a maximum residential density of twenty (20) dwelling units per acre and a maximum building height of forty (40) feet or three stories, whichever is less: APN #322-061-01, -08, -10, -12, -13, -14, -15, -16, -17, -18, -18, -19, -20, -21 (Site S1-200), APN #334-101-39, -40 (Site S3-082), APN #323-311-03 (Site S4-075), APN #334-101-39, -40 (Site S3-082), APN #323-231-18, -19 (Site S4-200), APN #323-081-35, -36 (Site S4-204B); and

WHEREAS, Zone Change 2024-02 would amend the Zoning Map by adding the "Affordable Housing Overlay" zoning designation to the following sites to allow a maximum residential density of thirty-five (35) dwelling units per acre and a maximum building height of forty (40) feet or three (3) stories, whichever is less: APN #322-061-01, -08, -10, -12, -13, -14, -15, -16, -17, -18, -19, -20, -21 (Site S1-200), APN #323-311-03 (Site S4-075); and

WHEREAS, Zone Change 2024-02 would amend the Zoning Map by adding the "Congregational Lands Overlay" zoning designation to the following sites to allow a maximum residential density of thirty-five (35) dwelling units per acre and a maximum building height of forty (40) feet or three (3) stories, whichever is less: APN #322-173-04, -07 (Site S2-008), APN # 343-591-01, -02, -03 (Site S3-012), APN #334-292-18 (Site S2-013), APN #343-581-09, 343-582-12, APN #323-171-07, -08, -09 (Site S3-210),; and

WHEREAS, Zone Change 2024-02 would amend the Zoning Map by adding the "Mixed Use Overlay" zoning designation to the following site to allow a maximum residential density of thirty-five (35) dwelling units per acre and a maximum building height of fifty (50) feet or four (4) stories, whichever is less: APN #322-121-07, -08 (Site S1-021); and

WHEREAS, the City Council has determined that Zoning Code Amendment 2024-02 constitutes a "Major Amendment" as defined in the Yorba Linda Right-to-Vote Amendment (Measure B) and is therefore to the approval of a majority vote of the electorate of the City to become effective; and



Section 11

WHEREAS, Zoning Code Amendment 2024-02 includes provisions that are part of the implementation programs and implementing actions of the adopted Housing Element, and is necessary to ensure that the City's Zoning Code is consistent with the City's General Plan, as required by State law; and

WHEREAS, the Zoning Code and the Zoning Map are "Planning Policy Documents" under the Yorba Linda Right-to-Vote Amendment, Yorba Linda Municipal Code Section 18.01.020 (Measure B), which has additional public notice and public hearing requirements that require the Planning Commission to hold a public hearing pursuant to Section 18.01.040 that otherwise may not be required under state law; and

WHEREAS, notices of a public hearing were published, posted, and delivered in accordance with State and City laws for the consideration by the Planning Commission of the proposed amendments to the Zoning Code (referred to herein as Zoning Code Amendment 2022-01) as part of the consideration of the adopted Housing Element and implementation programs included therein; and

WHEREAS, Zoning Code Amendment 2024-02, as identified in Exhibit "A" attached to this Ordinance, includes all of the amendments to the Zoning Code that constitute "Major Amendments" as defined in the Yorba Linda Right-to-Vote Amendment (Measure B) and are therefore individually and/or collectively subject to the approval of a majority vote of the electorate of the City to become effective. Zoning Code Amendment 2024-02 includes all of the amendments to the Zoning Code and Zoning Map that constitute a "Major Amendment" as defined in the Yorba Linda Right-to-Vote Amendment (Measure B) and are therefore subject to the approval of a majority vote of the electorate of the City to become effective; and

WHEREAS, in accordance with State and City laws, on May 15, 2024, the Planning Commission conducted a public hearing to receive public testimony with respect to Zoning Code Amendment 2024-02 as part of the consideration of the adopted Housing Element implementation programs included therein; and

WHEREAS, the Planning Commission considered the information provided by City staff, the public testimony, and the evidence presented at the Planning Commission public hearing on May 15, 2024, which includes, without limitation, the staff reports submitted by the Community Development Department; and

WHEREAS, on May 15, 2024, the Planning Commission, at a regular public meeting, considered and decided to recommend to the City Council the approval of Zoning Code Amendment 2024-02, subject to compliance, as applicable, with the requirements of Yorba Linda Right-to-Vote Amendment (Measure B), in furtherance of the implementation programs included in the Housing Element; and

WHEREAS, notices of a public hearing were published, posted, and delivered in accordance with State and City laws for the consideration by the City Council of Zoning Code Amendment 2024-02 as part of the consideration of the adopted Housing Element implementation programs included therein; and

WHEREAS, in accordance with State and City laws, on June 18, 2024, the City Council conducted a public hearing to receive public testimony with respect to Zoning Code Amendment 2024-02 as part of the consideration of the Housing Element and implementation programs included therein; and

WHEREAS, the City Council considered the information provided by City staff, the public testimony, and the evidence presented at the public hearing on June 18, 2024, which includes, without limitation, the staff reports submitted by the Community Development Department.

#### NOW, THEREFORE, THE CITY COUNCIL OF THE CITY OF YORBA LINDA DOES HEREBY ORDAIN AS FOLLOWS:

Section 1. On August 2, 2022, the City Council certified a Program Environmental Impact Report (PEIR) for the 2021-2029 Housing Element through Resolution No. 2022-5817. Pursuant to 14 California Code of Regulations, § 15164, an Addendum to the Program Environmental Impact Report for the City of Yorba Linda 2021-2029 Housing Element Implementation Programs (State Clearinghouse # 2022040574) has been prepared.

The City, serving as the CEQA Lead Agency for the Revised Project (see CEQA Guidelines Sections 15050-15051), determined in its independent judgment that the Revised Project does not meet any of the circumstances from CEQA Guidelines Section 15162 and that an Addendum to the 2022 Certified PEIR is the appropriate CEQA compliance document for the Revised Project. The City's finding is based on the following facts:

- a. As demonstrated in Section 4.0 of the Addendum, the Revised Project would not require major revisions to the previously-certified 2022 Certified PEIR because implementation of the Revised Project would neither result in any significant impacts to the physical environment that were not already disclosed in the 2022 Certified PEIR nor result in substantial increases in the severity of the environmental impacts previously disclosed in the 2022 Certified PEIR.
- b. Subsequent to the certification of the 2022 Certified PEIR, no substantial changes in the circumstances under which the Revised Project would be undertaken have occurred that would require major revisions to the 2022 Certified PEIR due to the involvement of new significant environmental effects or a substantial increase in the severity of previously identified significant effects.
- c. There is no evidence in the public record that new information of substantial importance has become available that is applicable to the Revised Project and/or the City (Project site), that was not known and could not have been known with the exercise of reasonable diligence at the time the 2022 Certified PEIR was certified and would alter the conclusions of the 2022 Certified PEIR.
- Section 2. The City Council has read and considered the amendments to the Zoning Code (referred to herein as "Zoning Code Amendment 2024-02") as part of the consideration of the adopted Housing Element implementation programs included therein.
- Section 3. Pursuant to Section 18.36.675 of the Yorba Linda Zoning Code, the City Council finds that Zoning Code Amendment 2024-02 is necessary to ensure that the Zoning Code is consistent within the City's General Plan policies, goals and objectives and is consistent with the objectives of the Zoning Code.

Section 4. The City Council finds that Zoning Code Amendment 2024-02 is necessary apply the development standards contained in Zoning Code Amendment 2022-01 and Zoning Code Amendment 2024-02 to specific sites identified in Zoning Code Amendment 2024-02, would permit and encourage the development of affordable housing opportunities pursuant to the Regional Housing Needs Assessment (RHNA) requirements, as set



11

forth in the Housing Element Law and applicable State Guidelines, in locations adjacent to supporting services and public transportation provided they are compatible with, and will not adversely impact, the integrity and continuity of adjacent uses.

Section 5. The City Council hereby accepts the recommendation of the Planning Commission as modified herein to adopt Zoning Code Amendment 2024-02, which includes Zone Change 2024-02, as part of the consideration of the adopted Housing Element implementation programs included therein.

Section 6. The City Council hereby adopts Zoning Code Amendment 2024-02, which includes Zone Change 2024-02, subject to each item identified therein to become effective only upon the approval by a majority vote of the electorate of the City of Yorba Linda voting "YES" on a ballot measure for the adoption of that item of Zoning Code Amendment 2024-02 at a duly noticed and held regular or special election of the electorate of the City of Yorba Linda.

Section 7. Pursuant to Elections Code section 9222, the City Council by subsequent ordinance or resolution shall identify the date of the election during which items identified in Zoning Code Amendment 2024-02, including Zone Change 2024-02, will be submitted for consideration by the electorate of the City of Yorba Linda, which election date shall be held not less than eighty-eight (88) days after the date of the subsequent ordinance or resolution ordering the election. Upon the ordering of the election by the City Council, the City Clerk shall be authorized and directed to take any and all necessary and proper actions to submit any identified items in Zoning Code Amendment 2024-02 to a vote of the electorate of the City of Yorba Linda in accordance with applicable State, County, and City laws, including the Yorba Linda Right-to-Vote Amendment (Measure B). The City Council hereby reserves the authority to submit the items identified in Zoning Code Amendment 2024-02, including Zone Change 2024-02, to a vote of the City of Yorba Linda in separate elections. None of the items identified in Zoning Code Amendment 2024-02, including Zone Change 2024-02, shall take effect until approved by a majority vote of the electorate of the City of Yorba Linda.

Section 8. If any section, subsection, sentence, clause, phrase, or portion of this Ordinance is, for any reason, held to be invalid or unconstitutional by the decision of any court of competent jurisdiction, such decision shall not affect the validity of the remaining portions of this Ordinance. The City Council of the City of Yorba Linda hereby declares that it would have adopted this Ordinance and each section, subsection, sentence, clause, phrase, or portion thereof, irrespective of the fact that any one or more sections, subsections, sentences, clauses, phrases, or portions thereof may be declared invalid or unconstitutional.

Section 9. This Ordinance is contingent upon a successful approval by the voters of the City of Yorba Linda and shall go into effect ten (10) days after such successful vote is declared by the legislative body.

Section 10. The City Clerk shall certify to the passage and adoption of this Ordinance, and shall cause the same to be published within fifteen (15) days after passage in accordance with law and as designated by resolution of the City Council, and shall cause this Ordinance and its certification, together with proof of publication, to be entered into the Book of Ordinances of the City of Yorba Linda.



#### EXHIBIT "A"

Zoning Code Amendment 2024-02 (Comprised of Item #1 - Item #18)

MODIFICATIONS TO THE CITY OF YORBA LINDA ZONING CODE (TITLE 18 OF THE YORBA LINDA MUNICIPAL CODE) AND ZONING MAP

<u>ITEM #1. Table 18.10-2 (Residential Development Standards) of the Yorba Linda Zoning Code is amended as follows:</u>

## TABLE 18.10-2 RESIDENTIAL DEVELOPMENT STANDARDS<sup>7</sup>

	Zones							
Standard	R-A	RLD	R-E	R-S	R-U	R-M	R-M-20	R-M-30
Maximum density (units per acre)	1.0	1.0	1.8	3.0	4.0	10.0	20.0	30.0
Minimum lot size <sup>1</sup>	1 acre	39,000 sq. ft.	15,000 sq. ft.	10,000 sq. ft.	7,500 sq. ft.	15,000 sq ft	1 acre	1 acre
Minimum lot width	130 ft.	110 ft.	100 ft.	80 ft.	75 ft.	100 ft.(corner) 125 ft.(interior)	135 ft. (corner) 165 ft. (interior)	135 ft. (corner) 165 ft. (interior)
Minimum lot depth	150 ft.	170 ft.	150 ft.	100 ft.	100 ft.	100 ft.(corner) 125 ft.(interior)	135 ft. (corner) 165 ft. (interior)	135 ft. (corner) 165 ft. (interior)
Maximum lot coverage	35%	35%	35%	35%	40%	45%	65%	70%
Maximum building height	35 feet, or 2 stories, whichever is less <sup>2</sup>					40 feet or 3 stories, whichever is less	50 feet or 4 stories, whichever is less	
Minimum front yard setback	40 ft.	35 ft.	30 ft.	25 ft.	20 ft.	20 ft.	20 ft.	20 ft.
Minimum side yard setback (interior)	3	3	3	10 ft.	4	4	4	4
Minimum side yard setback (street)	3	3	3	10 ft.	10 ft.	10 ft.5	10 ft.5	10 ft.5
Minimum rear yard setback	45 ft.	40 ft.	25 ft.	25 ft.	25 ft.	20 ft.	20 ft.	20 ft.
Minimum building separation <sup>6</sup>	10 ft.	10 ft.	10 ft.	10 ft.	10 ft.	10 ft.	20 ft.	20 ft.
Minimum dwelling size	1,500 sq. ft.	1,500 sq. ft.	1,500 sq. ft.	1,500 sq. ft.	1,300 sq. ft.	Studio = 750 sq. ft., 1 BR = 900 sq ft., 2 BR = 1,000 sq. ft., 3 BR = 1,200 sq. ft.	Studio = 550 sq. ft., 1 BR = 675 sq ft., 2 BR = 700 sq. ft., 3 BR = 900 sq. ft.	Studio = 550 sq. ft., 1 BR = 675 sq ft., 2 BR = 700 sq. ft., 3 BR = 900 sq. ft.



se	ctior
1	1

finimum arking per welling nit 2 covered + 1	uncovered covered + 1 uncovered 3+ bdrm = 1 covered + 1 uncovered, uncovered,
--	---

- Any legally established lot that is at least 4,000 sq. ft. and has a minimum twenty foot (20') wide vehicular access to a street may be used as a building site.
- Steeples, crosses and other religious symbols on churches and religious institutions may exceed the height limit in accordance with Section 18.24.110. See also Section 18.10.110.H and Section 18.26.030 of the Zoning Code for additional design standards related to height determinations for structures.
- <sup>3</sup> Side yard setbacks in R-A, RLD and R-E zones shall be ten percent (10%) of the lot width, but not less than ten (10) feet, and need be no more than twenty (20) feet.
- Interior side yard setbacks in R-U and R-M, R-M-20, and R-M-30 zones shall have a cumulative total of both side yards of twenty (20) feet; however, in no case shall a side yard be less than five (5) feet.
- <sup>5</sup> Front yard setback requirements shall be applied to all property frontages facing public streets for the R-M, R-M-20, and R-M-30 zones.
- The required 10-foot building separation standard shall not apply to small accessory structures as defined in Section 18.10.120.B. However, if the combined area of multiple small accessory structures located within three (3) feet of each other exceeds a combined one hundred twenty (120) square feet, each structure shall be considered a large accessory structure.
- Residential properties having a slope gradient of 15 percent (15%) or greater shall comply with the regulations contained in Chapter 18.30 of this title.

#### ITEM #2. The Yorba Linda Zoning Map is amended as follows:

The zoning for the proposed rezoning site located at the southeast corner of Rose Drive/Blake Rd – APN #322-061-01, -08, -10, -12 -13, -14, -15, -16, -17, -18, -19, -20, -21 (Site S1-200) will change from "Residential Estate" (RE) to "Residential Multiple-Family 20" (RM-20) to allow a maximum residential density of twenty (20) dwelling units per acre and a maximum building height of forty (40) feet or three (3) stories, whichever is less. The site will also be subject to the "Affordable Housing Overlay" (AFO) which will allow a maximum residential density of thirty-five (35) dwelling units per acre and a maximum building height of forty (40) feet or three (3) stories, whichever is less.

#### ITEM #3. The Yorba Linda Zoning Map is amended as follows:

The zoning for the proposed rezoning site located at 4791 and 4811 Eureka Avenue — APN #334-101-39, -40 (Site S3-082) will change from "Commercial — General" (CG) to "Residential Multiple-Family 20" (RM-20) to allow a maximum residential density of twenty (20) dwelling units per acre and a maximum building height of forty (40) feet or three (3) stories, whichever is less. The site will also be subject to the "Affordable Housing Overlay" (AFO) which will allow a maximum residential density of thirty-five (35) dwelling units per acre and a maximum building height of forty (40) feet or three (3) stories, whichever is less.

#### ITEM #4. The Yorba Linda Zoning Map is amended as follows:

The zoning for the proposed rezoning site located at 5300-5393 Richfield Road – APN #343-591-05, -06, -07, -25 (Site S3-207) will change from "Residential Urban" (RU) to "Residential Multi-family" (RM) to allow a maximum residential density of ten (10) dwelling units per acre and a maximum building height of thirty-five (35) feet or two (2) stories, whichever is less.

#### ITEM #5. The Yorba Linda Zoning Map is amended as follows:

The zoning for the proposed rezoning site located at 4742 Plumosa – APN #323-311-03 (Site S4-075) will change from "Commercial – General" (CG) to "Residential Multiple-Family 20" (RM-20) to allow a maximum residential density of twenty (20) dwelling units per acre and a maximum building height of forty (40) feet or three (3) stories, whichever is less. The site will also be subject to the "Affordable Housing Overlay" (AFO) which will allow a maximum residential density of thirty-five (35) dwelling units per acre and a maximum building height of forty (40) feet or three (3) stories, whichever is less.



Section 11

#### ITEM #6. The Yorba Linda Zoning Map is amended as follows:

The zoning for the proposed rezoning site located at 5005 and 5079 Mountain View Ave – APN #343-582-12, 343-281-07 (Site S3-024) will remain as "Residential Estate" (RE) and will also be subject to the "Congregational Lands Overlay" (CLO) which will allow a maximum residential density of thirty-five (35) dwelling units per acre and a maximum building height of forty (40) feet or three (3) stories, whichever is less.

#### ITEM #7. The Yorba Linda Zoning Map is amended as follows:

The zoning for the proposed rezoning site located at 17151 Bastanchury Rd – APN #322-173-04, -07 (Site S2-008) will remain as "Residential Estate" (RE) and will also be subject to the "Congregational Lands Overlay" (CLO) which will allow a maximum residential density of thirty-five (35) dwelling units per acre and a maximum building height of forty (40) feet or three (3) stories, whichever is less.

#### ITEM #8. The Yorba Linda Zoning Map is amended as follows:

The zoning for the proposed rezoning site located at 5320 Richfield Rd – APN #343-591-01, -02, -03 (Site S3-012) will remain as "Residential Urban" (RU) and will also be subject to the "Congregational Lands Overlay" (CLO) which will allow a maximum residential density of thirty-five (35) dwelling units per acre and a maximum building height of forty (40) feet or three (3) stories, whichever is less.

#### ITEM #9. The Yorba Linda Zoning Map is amended as follows:

The zoning for the proposed rezoning site located at 4861 Liverpool St – APN #334-292-18 (Site S2-013) will remain as "Residential Urban" (RU) and will also be subject to the "Congregational Lands Overlay" (CLO) which will allow a maximum residential density of thirty-five (35) dwelling units per acre and a maximum building height of forty (40) feet or three (3) stories, whichever is less.

#### ITEM #10. The Yorba Linda Zoning Map is amended as follows:

The zoning for the proposed rezoning site located at 18021-18111 Bastanchury Rd – APN #323-171-07, -08, -09 (Site S3-210) will remain as "West Bastanchury Planned Development" (PD) and will also be subject to the "Congregational Lands Overlay" (CLO) which will allow a maximum residential density of thirty-five (35) dwelling units per acre and a maximum building height of forty (40) feet or three (3) stories, whichever is less.

#### ITEM #11. The Yorba Linda Zoning Map is amended as follows:

The zoning for the proposed rezoning site located at 16951 Imperial Highway – APN #322-121-07, -08 (Site S1-021) will remain as "Commercial General" (CG) in the "Imperial Highway Combining Zone" (I) and will also be subject to the "Mixed-Use Overlay" (MUO) which will allow a maximum residential density of thirty-five (35) dwelling units per acre and a maximum building height of fifty (50) feet or four (4) stories, whichever is less.

#### ITEM #12. The Yorba Linda Zoning Map is amended as follows:

The zoning for the proposed rezoning site located at 18597-18602 Altrudy Ln – APN #323-231-18, -19 (Site S4-200) will change from "Residential Suburban" (RS) to "Residential Multi-family 20" (RM-20) to allow a maximum residential density of twenty (20) dwelling units per acre and a maximum building height of forty (40) feet or three (3) stories, whichever is less.

#### ITEM #13. The Yorba Linda Zoning Map is amended as follows:

The zoning for the proposed rezoning site located at 19081-19111 Yorba Linda Blvd – APN #323-081-35, -36 (Site S4-204B) will change from "Residential Estate" (RE) to "Residential Multi-family 20" (RM-20) to allow a maximum residential density of twenty (20) dwelling units per acre and a maximum building height of forty (40) feet or three (3) stories, whichever is less.

#### ITEM #14. The Yorba Linda Zoning Map is amended as follows:

The zoning for the proposed rezoning site located at 4341 Eureka Ave – APN #323-071-03 (Site S3-034) will change from "Residential Suburban" (RS) to "Residential Multi-family" (RM) to allow a maximum residential density of ten (10) dwelling units per acre and a maximum building height of thirty-five (35) feet or two (2) stories, whichever is less.

#### ITEM #15. The Yorba Linda Zoning Map is amended as follows:

The zoning for the proposed rezoning site located at 5225-5227 Highland Ave — APN #343-561-08, -09 (Site S3-205A) will change from "Residential Estate" (RE) to "Residential Multi-family" (RM) to allow a maximum residential density of ten (10) dwelling units per acre and a maximum building height of thirty-five (35) feet or two (2) stories, whichever is less.

#### ITEM #16. The Yorba Linda Zoning Map is amended as follows:

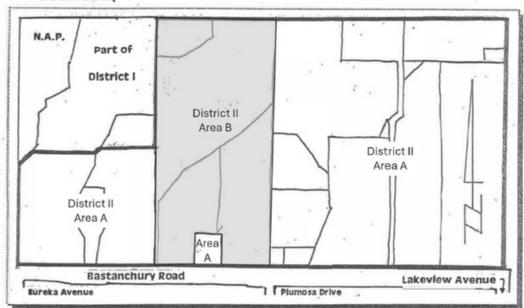
The zoning for the proposed rezoning site located at 17651 Imperial Highway – APN #323-051-26, -027 (Site S3-211) will change from "Residential Suburban" (RS) to "Residential Multi-family" (RM) to allow a maximum residential density of ten (10) dwelling units per acre and a maximum building height of thirty-five (35) feet or two (2) stories, whichever is less.



ITEM #17. The West Bastanchury Planned Development (PD) text for District II is amended as follows:

# WEST BASTANCHURY PRD DISTRICT II

District II Map



Size: 66.5 acres

Density: 1.0 dwelling units per acre (Area A) & no more than 98 total units (Area B)

Location: the northwest quadrant of Bastanchury Road and Lakeview Avenue, except

for the westerly 17 acres (District I)

APNs: Area A

323-171-05,06,07, 323-181-02,03, 323-121-01,02,03,04,05

323-191-01,02,03,04,05,06,07,08

Area B

323-181-04 (max 18 units) & 323-181-05,06,07 (max 80 units)

Uses

Permitted: Same as for RA (Residential Agricultural) zone for Area A and RM for Area B

Development

Standards: Same as for RA for Area A and same as RM for Area B

Street

Standards: Rustic - rolled curb with no sidewalks, unless sidewalks determined necessary

for public safety; trail(s) may be used to provide access to arterials

Trails: Provide for equestrian trail connection with the Vista Del Verde Master

Planned Community along the northern perimeter of District II

Arterial Access and

Setbacks: With new subdivisions, no lots to front on or take access from the arterial

(Bastanchury and/or Lakeview); there shall be a twenty-five foot landscape setback (measured from curb) to perimeter wall (sidewalk and/or trail included

within this setback)



ITEM #18. The Savi Ranch Planned Development (PD) text is amended as follows:

ZONING CODE AMENDMENT 2024-02 AMENDING SAVI RANCH PD

Conditions or circumstances not specifically provided for in these regulations, shall be regulated by provisions of the Yorba Linda Zoning Code. In cases of conflict between provisions of the Yorba Linda Zoning Code and provisions in the Commercial Retail designation of the Savi Ranch PC zone, the following regulations shall prevail:

#### DEFINITION

Commercial Retail - this area is intended for commercial retail users, primarily "big box development, major retailers of considerable size, and support commercial uses within the designated retail center.

#### PROPERTY DEVELOPMENT STANDARDS

Lot area	10,000 sq.ft.
Lot width	60 ft.
Lot depth	100 ft.
Front Yard Setback	5 ft.
Side Yard Setback	-
Side Yard (Street Side)	5 ft.
Rear Yard Setback	-
Max. Bldg. Height	45 ft.

#### PERMITTED USES

The following uses are permitted or conditionally permitted in the Commercial Retail designation of the PC Zone for Savi Ranch:

POTENTIAL USES	PERMITTED\CUP		
Alcoholic Beverage Sales	c		
Ancillary Food & Beverage Sales	P		
Apparel Store	P		
Appliance Store	P		
Books, Gifts & Stationary Store	p		
Cellular Antenna Sites	C		
Commercial Recreation Facilities	c		
Computer Store	P		
Convenience Store	C		
Department Store	P		
Drive Through Restaurants	C		
Drug Store\Pharmacy	P		
Furniture Store	P		
rumture store	P P		
General Retail	-		
Grocery Store	С		
	P		
Hardware\Home Improvement	C		
Health Club	С		
Hotel\Motel	C		
Movie Theater	P		
Music\ Video Store	P		
Office Supplies	P		
Pet Store	C		
Restaurant	P		
Retail Warehouse Store	P		
Sporting Good Store	P		
Toy Store	P		
Vehicle Sales and Leasing	C		
Video Arcade	89		

Uses of a similar nature and intensity as the above mentioned uses, as well as temporary uses, may be permitted with the approval of the Community Development Director.

Uses which do not pertain to a retail commercial center would not be permitted. Such uses include, but are not limited to the following: service\gas stations, car washes, churches, educational facilities, office uses, catering, medical facilities, etc.

Certain parcels identified in the 2021-2029 Housing Element and in Zone Change 2024-002 are permitted to allow for residential use at a minimum density of forty (40) dwelling units per acre and a maximum of sixty (60) dwelling units per acre.

TO WIND CORNEY TO BE THE THE

#### 4. PARKING

Off street parking standards shall be the same as those described in the Yorba Linda Zoning Code, Chapter 18.22, with the exception of Section 18.22.040.D.5 which requires a minimum of six foot wide landscape planters between facing rows of parking. Instead, a combination of six foot wide planters and/or diamond shaped tree wells between the facing rows of parking will be permitted in the Commercial Retail designation of the Savi Ranch PC Zone.

a sit of the control of the control

## 5. SIGNAGE

- a. For the shopping center, there shall be allowed two illuminated, freestanding-base mounted identification signs at the entrance to the center, not to exceed 100 square feet in area per side and eight feet in height. A minimum of 15 percent or more of said sign shall be allocated for the shopping center's name, with not more than 85% of the sign being allocated for up to eight individual tenant i.d. panels.
- b. For each use\tenant, one primary sign over the front entrance is allowable with the following maximum sign area:

CERTIFICATION OF STATE OF STAT

Building Square Footage	Max. Sign Area	Letter Height
Tenants 45,000 s.f. to 130,000 s.f.	300 square feet	7 feet*
Tenants 20,000 s.f. to 44,999 s.f.	200 square feet	6 feet*
Tenants 12,000 s.f. to 19,999 s.f.	150 square feet	4 feet*
Tenants under 12,000 s.f.	100 square feet	3 feet*
* Initial capital letter may exceed letter he		est all all all and a

- c. For each use\tenant, a secondary sign is permitted, which shall be placed on a side of the building fronting on a street, parking lot, or major drive aisle, and may not exceed 60% of the sign area of the primary sign allowed for such tenant. If a building has more than two sides fronting onto a street, parking lot, or major drive aisle, the tenant may request approval for a third sign from the Community Development Director.
- d. Individual monument signs, internal directional signs, menu boards shall follow the specification of the Zoning Code, or as otherwise approved by the Community Development Director.
- e. A movie theater marquee must be mounted on the theater building and may not exceed the maximum sign area established above. The theater marquee shall be in addition to the allowable building signage for the theater.

General sign specifications shall be the same as those described in the Yorba Linda Zoning Code, Chapter 18.24.



## SAVI RANCH (PD)

#### PROPERTY DEVELOPMENT STANDARDS

	OFFICE & COMMERCIAL	SUPPORT COMMERCIAL	INDUSTRIAL R&D	COMMERCIAL RETAIL
LOT AREA*	½ acre	½ acre	½ acre	10,000 sq. ft.
LOT WIDTH	150 ft.	100 ft.	100 ft.	60 ft.
LOT DEPTH	150 ft.	100 ft.	100 ft.	100 ft.
FRONT YARD	20 ft.	20 ft.	15 ft.	5 ft.
SIDE YARD,	20 ft.	20 ft.	15 ft.	5 ft.
STREET SIDE SIDE YARD	10 ft.	10 ft.	10 ft.	-
REAR YARD	10 ft.	10 ft.	0 ft.	
BUILDING HEIGHT	55 ft.**	35 ft.	55 ft.***	45 ft.***
MAXIMUM				-
DWELLING SIZE DISTANCE BETWEEN				-
BUILDINGS LOT COVERAGE (MAXIMUM)	60%	35%	50%	-

Condominium sites for office, commercial, and industrial uses shall not have minimum building parcel size.

<sup>\*\*</sup> No building shall exceed a height of 55 feet, except that subject to a Conditional Use Permit buildings (in Office and Commercial area) may be constructed to a height of 12 stories.

<sup>\*\*\*</sup> On Housing Element sites, the maximum building height shall be 85 feet and no more than five residential stories. For mixed use development on Housing Element sites, the maximum height of 85 feet may be exceeded through the approval of a Conditional Use Permit and Design Review. In no case shall the building height exceed one hundred (100) feet.



P. OFFICE AND INDUSTRIAL PARK ZO.

No Savi Ranch

FILE

SECTION 1 - PURPOSES

The purpose of the PC, Office and Industrial Park Zone is to accommodate the introduction of various office, commercial, and industrial and open space uses into a single comprehensive development. The Office and Industrial Park Zone will facilitate the integration of these uses in a manner which creates a functional and aesthetically pleasing employment complex. Four land use categories constitute this zone in accordance with the following purposes (refer to attached map for location of land use areas):

- A. Office and Commercial this area is intended as a location for uses of an office or primarily retail commercial function. The area will accommodate multi-story office buildings as well as retail commercial uses serving a clientele located outside as well as within the Office and Industrial Park Zone.
- B. Support Commercial this area is intended as a location for low intensity commercial, office, or recreational uses. Topographic considerations such as significant slopes and land area preclude high intensity development yet offer opportunities for low intensity uses having good visibility from the Riverside Freeway.
- C. Industrial/Research and Development this area is intended as a location for high technology industries primarily in fields of electronics, instruments, and machinery which are labor-intensive, growth oriented, and environmentally clean, as well as related and complimentary light industrial and service commercial uses.
- Open Space Preserve this area is intended for passive and active open space uses. It is intended that this area will serve as an open space link between Yorba and Featherly Regional Park, as well as an area for the recreational uses ancillary to the employment complex. This area is coterminus with the City of Yorba Linda PLANNING DEPT.

SEP 3 1982



SECTION 2 - PERMITTE, SES

#### A. Office and Commercial

Offices

- General retail
- Food service
- Hotels and motels
   Medical, dental and related health care services for humans
- . Nuseries

Public service utility offices
Recreational facilities
Service stations
Parking facilities
Theaters and entertainment complexes
Veterinary offices
Public utility installations

Roads

- Temporary uses as permitted by the Planning Director Uses of a similar nature and intensity as the above.
- .\* Certain parcels identified in the 2008-2014 Housing Element and in Zone
  Change 2011-01B are permitted to allow for residential use at a maximum
  density of thirty (30) dwelling units per acre and a maximum building height
  of fifty (50) feet or four (4) stories, whichever is less, in accordance
  with the property development standards set forth in the "Residential
  Multiple-Family 30" (R-M-30) zone.
- Certain parcels identified in the 2021-2029 Housing Element and in Zone Change 2024-002 are permitted to allow for residential use at a minimum density of forty (40) dwelling units per acre and a maximum of sixty (60) dwelling units per acre.



B. Support Commercial.

Convenience packaged-good retail stores
Hotels, motels, inns
Food service
Offices
Public utility installation

Roads

- . Temporary uses as permitted by the Planning Director
- . Vehicle sales facilities (conditional use permit required)
  - Includes ancillary support services that operate in conjunction with a vehicle sales facility (e.g. vehicle repair and vehicle rental) - conditional use permit required
- . Uses of a similar nature and intensity as the above.
  - However, uses such as commercial recreation (e.g. dance and martial arts studios), tutoring facilities, and churches/ temples/religious institutions are expressly prohibited within the zone.
- Certain parcels identified in the 2008-2014 Housing Element and in Zone Change 2011-01B are permitted to allow for residential use at a maximum density of thirty (30) dwelling units per acre and a maximum building height of fifty (50) feet or four (4) stories, whichever is less, in accordance with the property development standards set forth in the "Residential Multiple-Family 30" (R-M-30) zone.
- C. Industrial/Research and Development

Blueprinting, printing, xerox and related service uses Distribution, storage. wholesaling and warehousing uses Food service

General manu. turing and assembly uses Industrial and office condominiums Offices

Repair shops

Testing facilities

Uses engaged in research, laboratories and compatible light manufacturing

Parking facilities

Public utility installations

Roads

Temporary uses as permitted by the Planning Director Uses of a similar nature and intensity as the above.

 Certain parcels identified in the 2021-202g Housing Element and in Zone Change 2024-002 are permitted to allow for residential use at a minimum density of forty (40) dwelling units per acre and a maximum of sixty dwelling units per acre.



#### D. Open Space Preserve

- Flood and Road Projects flood control channels, levees, spreading grounds and basins, roads, bridges and storm drains constructed in accordance with plans meeting the approval of the City Engineer
- Agriculture all permitted agricultural use types except agricultural processing and tree crops
- Park Projects parks, campgrounds, picnic grounds, trails,
   wildlife and natural preserves, and similar open space uses.

The following uses are permitted subject to the issuance of a Conditional Use Permit:

Rublic utility facilities

Temporary structures which can be readily removed within the time available for flood warning

Recreation areas, parks, campgrounds, playgrounds, fishing lakes, hunting clubs, riding and hiking trails, golf courses, athletic fields, parking lots, wildlife and natural preserves, and similar open space uses without permanent structures or improvements, except restrooms

Excavation and 'emoval of rock, sand, gravel and other materials.

The following uses are specifically prohibited:

Landfills

Excavations that will tend to broaden the floodplain or direct flood flows out of the natural floodplain

Human habitations

Storage of flotable substances or materials which will add to the debris load of a stream or watercourse

Storage of Dangerous Material - storage of chemicals, explosives, \*\* flammable liquids or other toxic materials.



## B. Off-Street Parking

Off-street parking standards shall be the same as expressed in Section 14 of the Yorba Linda Zoning Ordinance, except that a maximum of twenty-five (25) percent of required off-street parking spaces may be designed to accommodate compact automobiles. Compact vehicle parking spaces shall have a minimum dimension of 8 feet by 16 feet.



SECTION 4 - PERFORMANCE STANDARDS

Performance standards, governing noise standards; landscaping maintenance, screening of mechanical equipment, odor, radioactivity, heat and glare, vibration, fire and explosion hazard and outdoor storage area shall be governed the City of Yorba Linda Zoning Ordinance.

SECTION 5 - SIGNS

Signs shall be governed according to Chapter 18.24 of the Yorba Linda Zoning Ordinance with the following exceptions:

- A. In the Office and Commercial sub area, buildings in excess of two (2) stories shall be permitted to exceed 30 square feet per building sign subject to the approval of the Community Development Director.
- B. In the Support Commercial sub area, each use shall be permitted one lighted freestanding sign not exceeding 75 square feet in area.
- C. In the Industrial/Research and Development sub area, freestanding signs shall be ground-mounted or monument type signs (as opposed to pole or pylon) and shall not exceed a height of six (6) feet.

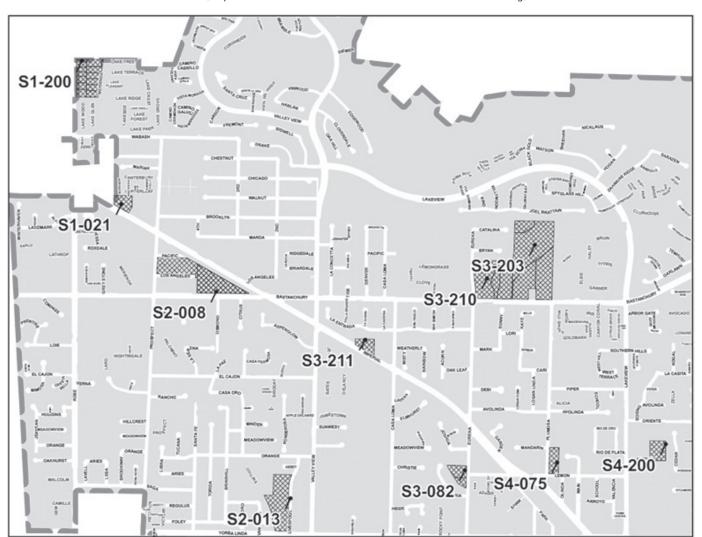
#### SECTION 6 - SPECIAL REQUIREMENTS FOR HOUSING DEVELOPMENT

- A. Uncovered parking spaces, common open space areas, and private patios and stoops shall be permitted within setback areas provided that a masonry wall six feet in height and screen landscaping at least 5 feet in width is erected and maintained between such uses and the property line. In addition, uncovered parking spaces within front and street-side setback areas, however, shall be located a minimum of 10 feet from the property line as required in Section 18.22.040 (C)(2)(f).
- B. Landscaping. The following landscaping standards shall apply. These standards shall override Section 18.10.110 (C)(2) and 18.10.110 (C)(3), if applicable:
  - 1. A minimum 50 percent of the building site area, exclusive of building footprints, shall be landscaped and provided with an adequate underground irrigation system.
  - 2. A minimum of 25 percent of the building site area, exclusive of building footprints, shall accommodate private, active patio areas or active areas for common use of residents such as BBQs, playgrounds, hardscape features, and outdoor seating areas. The active areas for common use of residents shall comprise no less than one-fifth of this 25 percent of building site area.
- C. The minimum unit size shall be:
  - 1. Studio units: 400 square feet
  - 2.1-bedroom units: 600 square feet
  - 3. 2-bedroom units: 700 square feet
  - 4. 3-bedroom units: 900 square feet

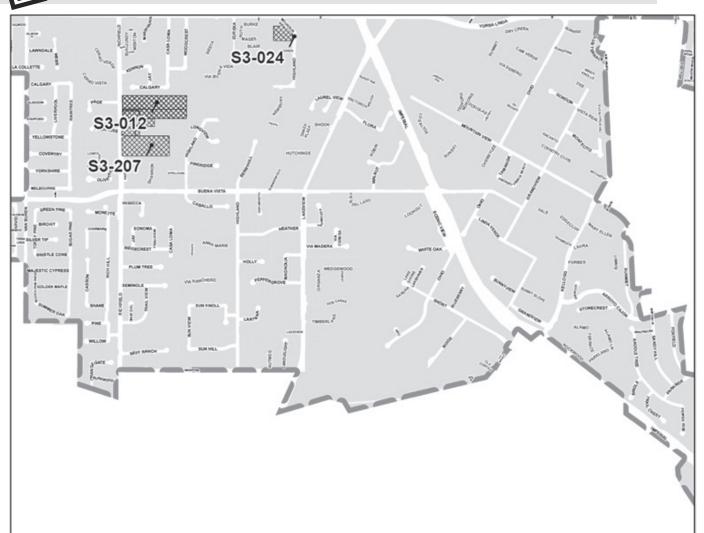


**EXHIBIT C** 

[Map of Nineteen Sites With General Plan Amendment Or Rezoning]



# Section 11







Section 11



Section 11

Impartial Analysis City of Yorba Linda Measure JJ

California law requires that cities establish land use regulations for locations within the City that can accommodate existing and projected housing needs. This ballot measure ("Measure") was placed on the ballot by the Yorba Linda City Council as part of the City's effort to comply with State housing laws. The Measure (implementing City Ordinance Nos. 2024-1109 and 2024-1111) increases the allowable number of residential dwelling units, along with maximum building heights, that can be built at specific locations within the City. The locations, along with a "site" reference, are:

Southeast corner Rose Drive and Blake Road (S1-200)

4791 and 4811 Eureka Avenue (S3-082)

4742 Plumosa Drive (S4-075)

22722 Old Canal Road (S6-015)

22711 Oak Crest Circle (S6-020)

17151 Bastanchury Road (S2-008)

5320 Richfield Road (S3-012)

4861 Liverpool Street (S2-013)

5091 and 5005 Mountain View Avenue (S3-024)

18021-18111 Bastanchury Road (S3-210)

Vacant Parcel west of 16951 Imperial Highway (S1-021)

5300-5392 Richfield Road (S3-207)

18597-18602 Altrudy Lane (S4-200)

19081-19111 Yorba Linda Boulevard (S4-204B)

17651 Imperial Highway (S3-211)

18101-19251 Bastanchury Road (S3-203)

Vacant Parcel east of Quarter Horse Drive Trailhead and west of 20303 Fairmont Boulevard (S5-008)

Generally 23030-23060 Eastpark Drive and 23000-23081 Savi Ranch Parkway (S6-025)

If a majority of voters vote "yes", the Land Use Element and Land Use Diagram of the City's General Plan and the City's Zoning Map, Zoning Code and regulations will be amended to allow:

Maximum residential density of 3 units per acre: S5-008

Maximum residential density of approximately 5 units per acre: S3-203

Maximum residential density of 10 units per acre: S3-211 and S3-207.

Maximum residential density of 20 units per acre and a maximum height of 40 feet or three stories, whichever is less: S4-200 and S4-204B.

Maximum residential density of 35 units per acre and a maximum height of 40 feet or 3 stories, whichever is less: S1-200, S3-082, S4-075, S2-008, S3-012, S2-013, S3-024, and S3-210.

Maximum residential density of 35 units per acre and a maximum height of 50 feet or 4 stories, whichever is less: \$1-021.

Maximum residential density of 60 units per acre and a maximum height of 85 feet (100 feet if approved by a discretionary permit) or 5 residential stories, whichever is less: S6-015, S6-020, and S6-025.

The Measure does not require that housing be constructed on the sites but merely allows such housing to potentially be built. Whether a property is developed is up to the property owner.

If the City does not comply with State housing laws, the City is potentially susceptible to legal ramifications such as loss of local land use control, State and private party litigation, the loss of State funding, and substantial fines and attorney's fees.

THE ABOVE STATEMENT IS AN IMPARTIAL ANALYSIS OF MEASURE JJ. IF YOU DESIRE A COPY OF THE ORDINANCES OR MEASURE, PLEASE CALL THE ELECTIONS OFFICIAL'S OFFICE AT (714) 961-7150 AND A COPY WILL BE MAILED AT NO COST TO YOU.

City Attorney, Todd Litfin



#### Argument in Favor of Measure JJ

We face a critical decision regarding the future of our beautiful city. The State of California has mandated housing numbers for every city, and we must choose: plan it ourselves or leave it to developers. Yorba Linda created a resident working group with members from across the city to address this issue. The plan before you today is their thoughtful, comprehensive solution. We urge you to vote YES on Measure JJ to maintain local landuse control and protect Yorba Linda's unique character.

A YES vote on Measure JJ will stop State bureaucrats and developers from altering our neighborhoods without our input. By law, Yorba Linda must designate areas for housing, and this measure allows city voters to decide where these units will be placed. Remember, cities do not build housing but must zone for it. If Measure JJ fails, the State could impose its own housing plan, bypassing our community's voice. This could lead to costly legal battles and challenges to Measure B, potentially stripping away our right to vote on land-use issues.

A pressing concern is Builder's Remedy. Without an approved housing plan, developers can bypass local zoning rules and increase housing density without our consent. This is already happening in several nearby cities. We must prevent this from occurring in Yorba Linda.

Voting YES on Measure JJ will:

- Protect existing open spaces
- · Maximize local control over housing projects
- · Limit traffic impacts
- Preserve the character of single-family neighborhoods
- · Revitalize Savi Ranch's living and shopping experience
- Safeguard residents' rights to vote on future zoning changes

This measure represents the best possible scenario for preserving Yorba Linda's charm. The choice is clear: either we, the residents, decide our city's future, or developers will dictate it without our approval. Let's make the right decision for our community. Vote YES on Measure JJ.

s/ Frank Stefano Stefano Golden Baked Ham Small Business Owner

s/ Beth Haney

s/ Donald LaCommare YLPA President

s/ David Romacinski

No argument against this measure was submitted.